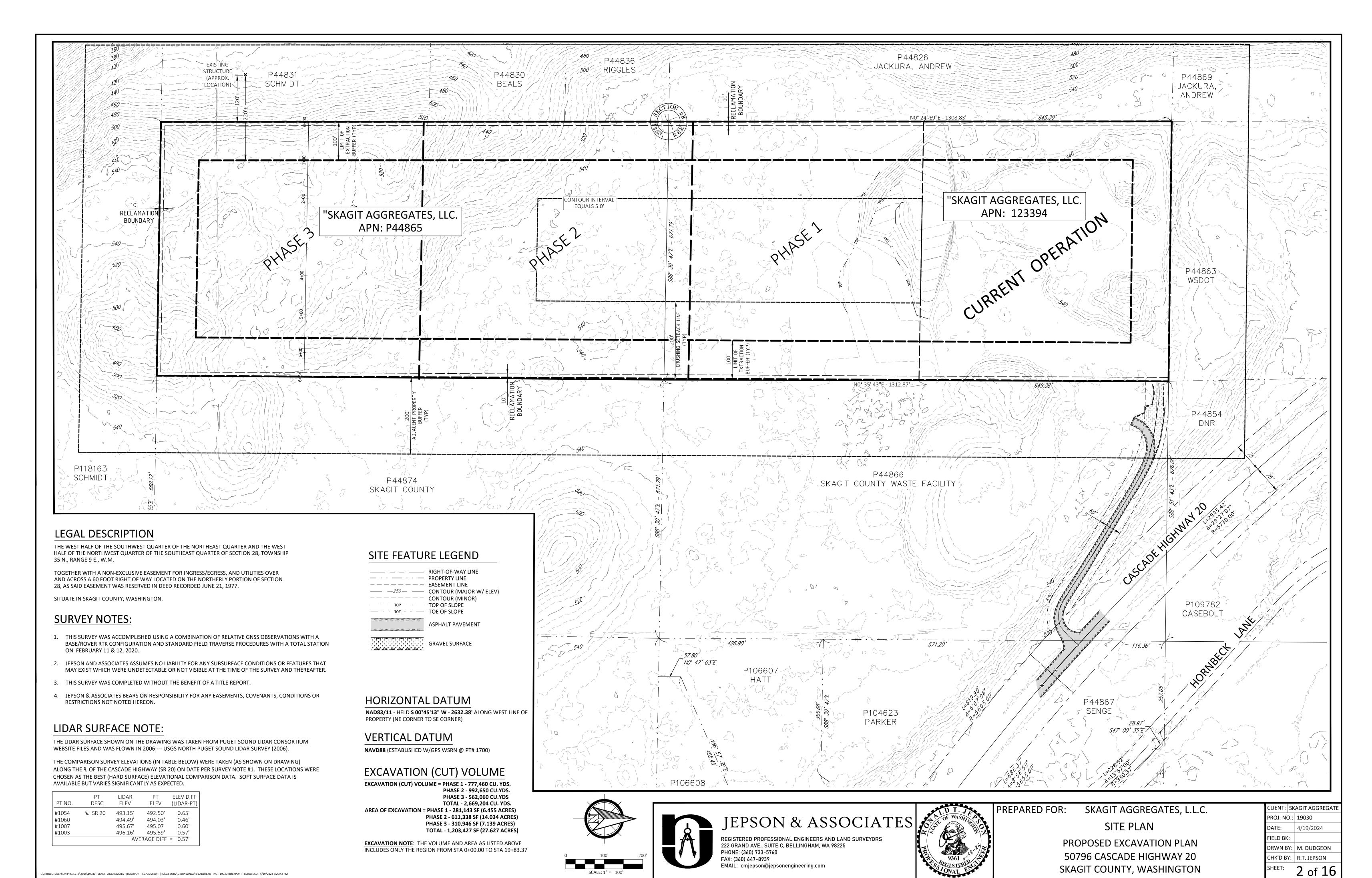
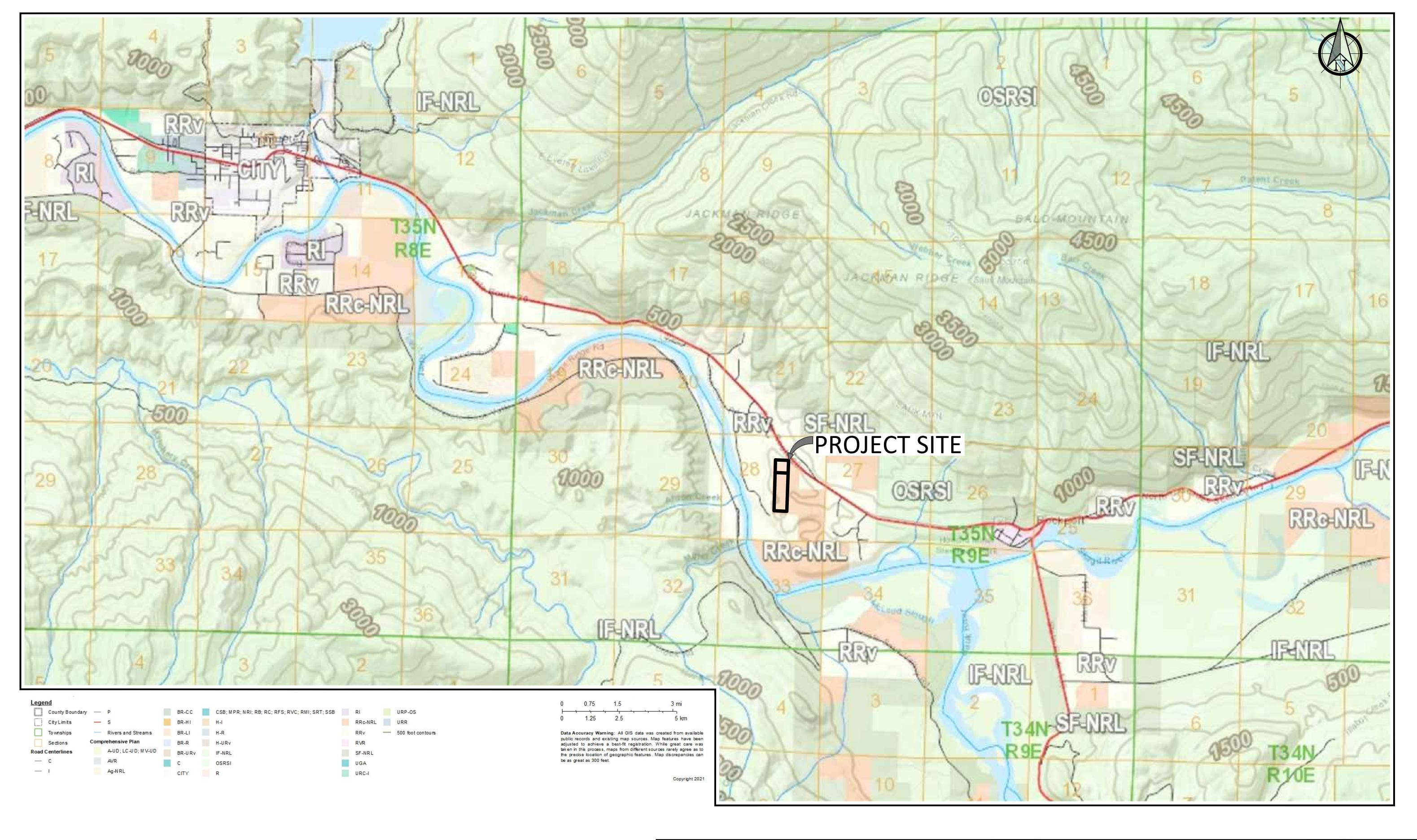

## ROCKPORT MINING AND RECLAMATION PLANS (SKAGIT CO. SUP) P44826 P44836 RIGGLES JACKURA, ANDREW P44831 SCHMIDT P44830 BEALS P44869 JACKURA, ANDREW N0° 24!-19"E - 1308.83" CONTOUR INTERVAL EQUALS 5.0' "SKAGIT AGGREGATES, LLC. RECLAMATION BOUNDARY "SKAGIT AGGREGATES, LLC. APN: P44865 WSDOT MINE P44863 WSDOT P44854 DNR °118163 CHMIDT P44866 P44874 SKAGIT COUNTY WASTE FACILITY SKAGIT COUNTY FORMER SKAGIT CO. MINE LOCATION MAP - PROJECT SITE DRAWING LIST SHEET 1 COVER - VICINITY MAP Concrete SHEET 2 SITE PLAN 426.90' 571.20' SHEET 3 GIS ZONING MAP 57.80' NO° 47' 03"E SHEET 4 EAST ENTRY EXHIBIT P106607 HATT SHEET 5 PRE-MINING MAP SHEET 6 RECLAMATION SEQUENCE MAP SHEET 7 PHASE 1 MINING P44867 SHEET 8 PHASE 1 CROSS-SECTIONS SENGE SHEET 9 PHASE 2 MINING PROJECT SITE SHEET 10 PHASE 2 CROSS-SECTIONS SHEET 11 PHASE 3 MINING SHEET 12 PHASE 3 CROSS-SECTIONS SHEET 13 FINAL RECLAMATION PREPARED FOR: SKAGIT AGGREGATES, L.L.C. CLIENT: SKAGIT AGGREGATE SHEET 14 PHASE 1 GRADING PLAN —USGS MAP UTILIZED— JEPSON & ASSOCIATES PROJ. NO.: 19030 COVER - VICINITY MAP - SCC 14.16.440(8)(a)(i) LAKE SHANNON QUADRANGLE SAUK MOUNTAIN QUADRANGL SHEET 15 PHASE 2 GRADING PLAN 4/19/2024 WASHINGTON-SKAGIT COUNTY WASHINGTON-SKAGIT COUNT REGISTERED PROFESSIONAL ENGINEERS AND LAND SURVEYORS 222 GRAND AVE., SUITE C, BELLINGHAM, WA 98225 PHONE: (360) 733-5760 FAX: (360) 647-8939 7.5 MINUTE SERIES 7.5 MINUTE SERIES FIELD BK: SHEET 16 PHASE 3 GRADING PLAN SITE PLAN W/AERIAL, LOCATION MAP & DRAWING LIST ROCKPORT QUADRANGLE DRWN BY: M. DUDGEON WASHINGTON-SKAGIT COUNTY WASHINGTON-SKAGIT COUNTY 50796 CASCADE HIGHWAY 20 CHK'D BY: R.T. JEPSON 7.5 MINUTE SERIES EMAIL: cmjepson@jepsonengineering.com SKAGIT COUNTY, WASHINGTON 1 of 16

L:\PROJECTS\JEPSON PROJECTS\2019\19030 - SKAGIT AGGREGATES - (ROCKPORT, 50796 SR20) - [PS]\03-SURV\C-DRAWINGS\1-CADD\EXISTING - 19030-ROCKPORT - RCROTEAU - 4/19/2024 3:20:41 PM



ROJECTS\JEPSON PROJECTS\2019\19030 - SKAGIT AGGREGATES - (ROCKPORT, 50796 SR20) - [PS]\03-SURV\C-DRAWINGS\1-CADD\EXISTING - 19030-ROCKPORT - RCROTEAU - 4/19/2024 3:20:42 PM





JEPSON & ASSOCIATES

REGISTERED PROFESSIONAL ENGINEERS AND LAND SURVEYORS 222 GRAND AVE., SUITE C, BELLINGHAM, WA 98225 PHONE: (360) 733-5760 FAX: (360) 647-8939 EMAIL: cmjepson@jepsonengineering.com

OF WASHINGTOO

PREPARED FOR:

SKAGIT AGGREGATES, L.L.C.

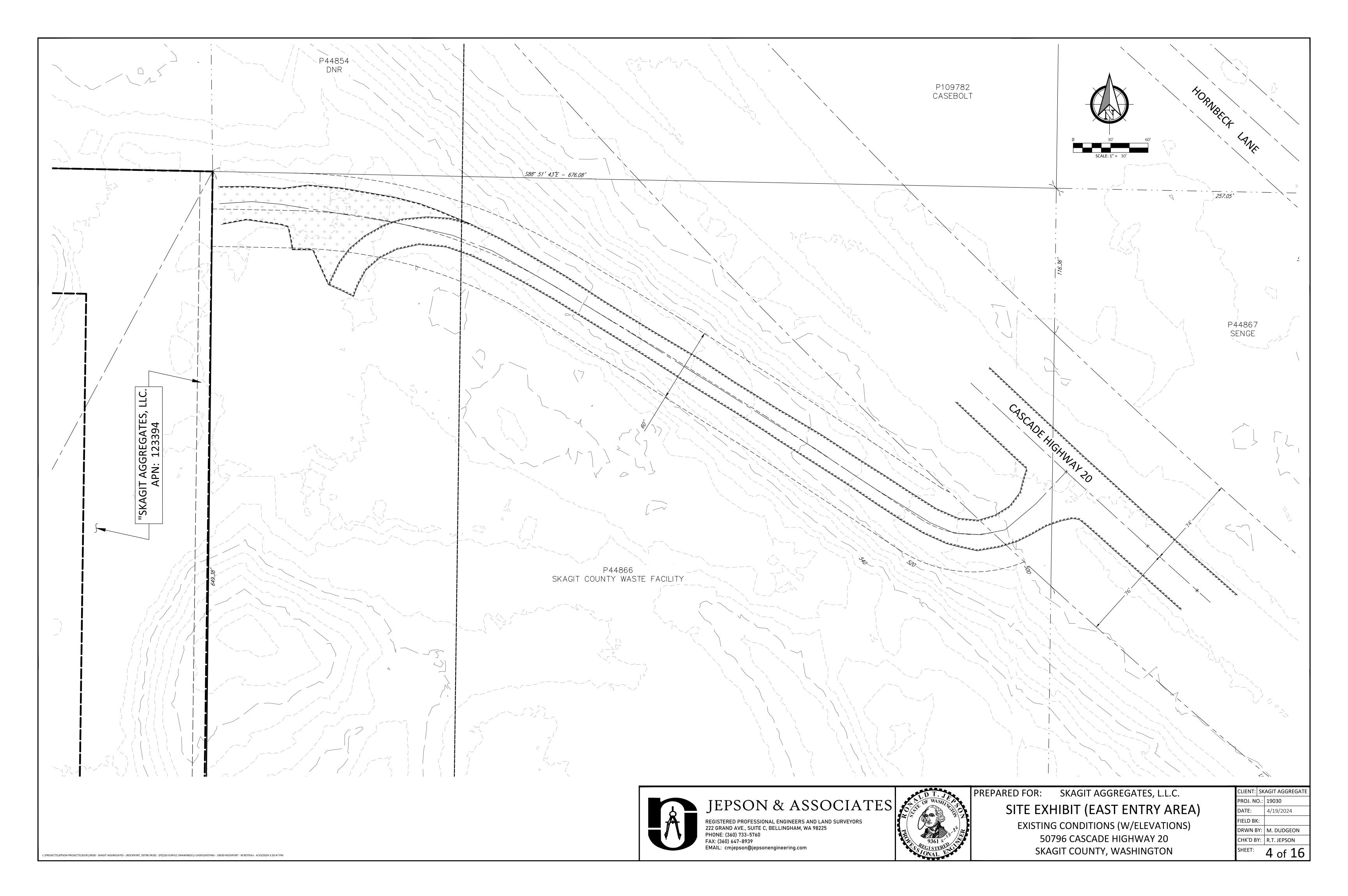
GIS ZONING MAP

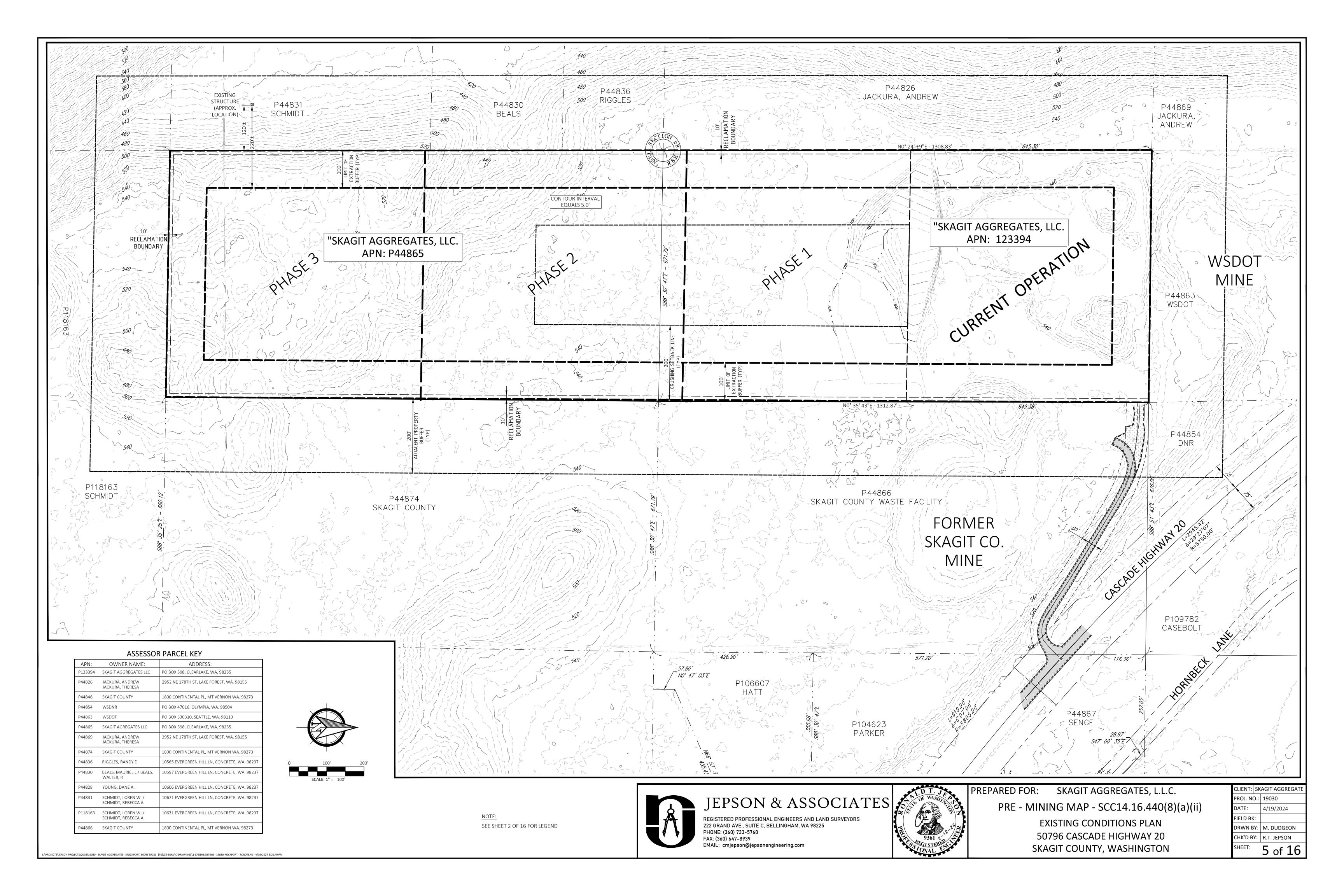
SITE PLAN W/AERIAL, LOCATION MAP & DRAWING LIST

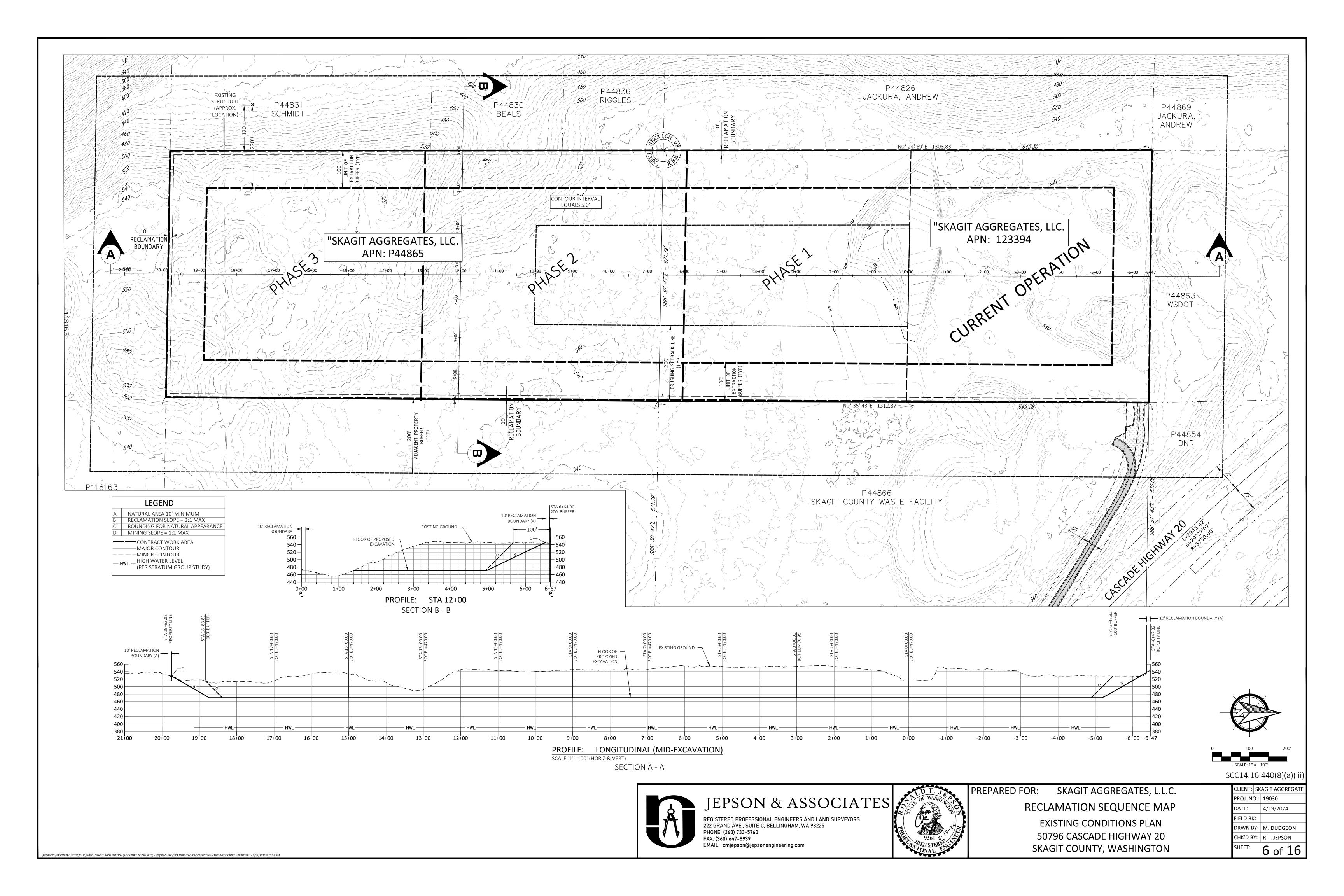
50796 CASCADE HIGHWAY 20

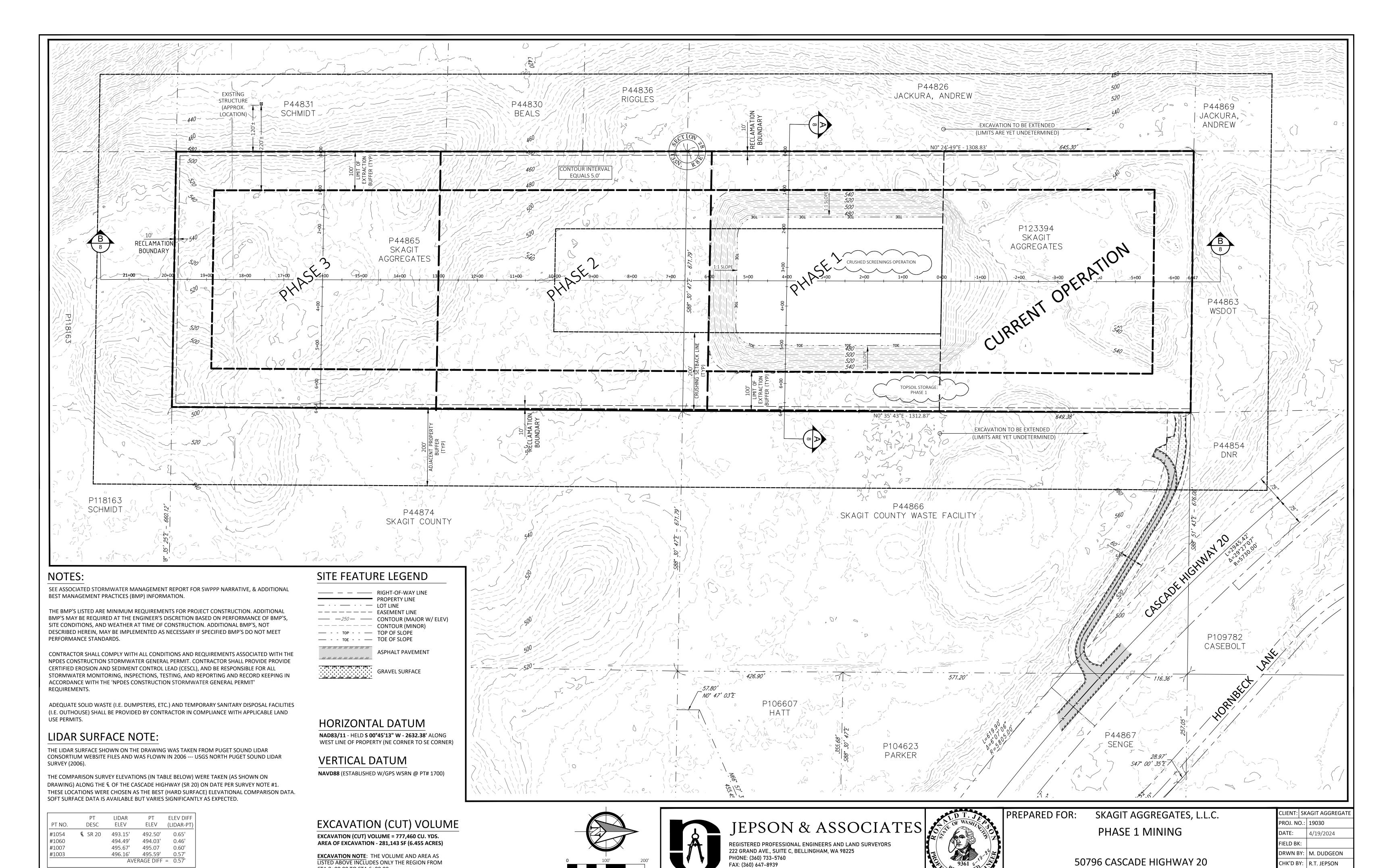
SKAGIT COUNTY, WASHINGTON

CLIENT:	SK	AGIT AGGR	EGATE
PROJ. NO	O.:	19030	·
DATE:		4/19/2024	
FIELD BK	(:		
DRWN B	SY:	M. DUDGE	ON
CHK'D B	Y:	R.T. JEPSOI	N
SHEET:		3 of 3	16









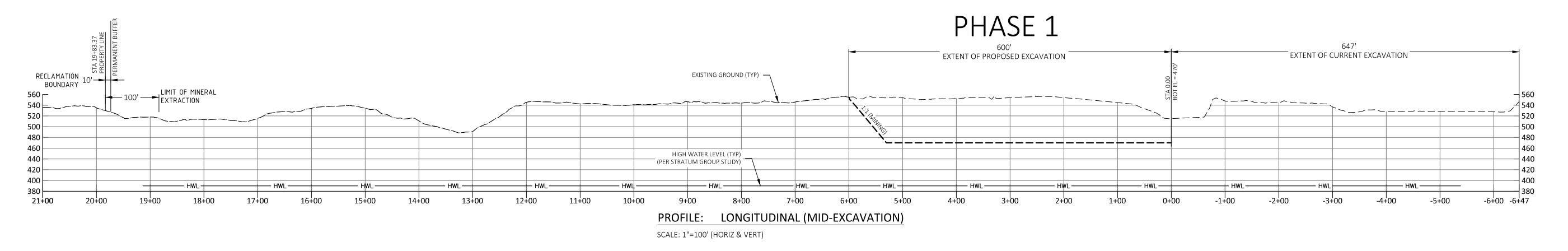
EMAIL: cmjepson@jepsonengineering.com

SKAGIT COUNTY, WASHINGTON

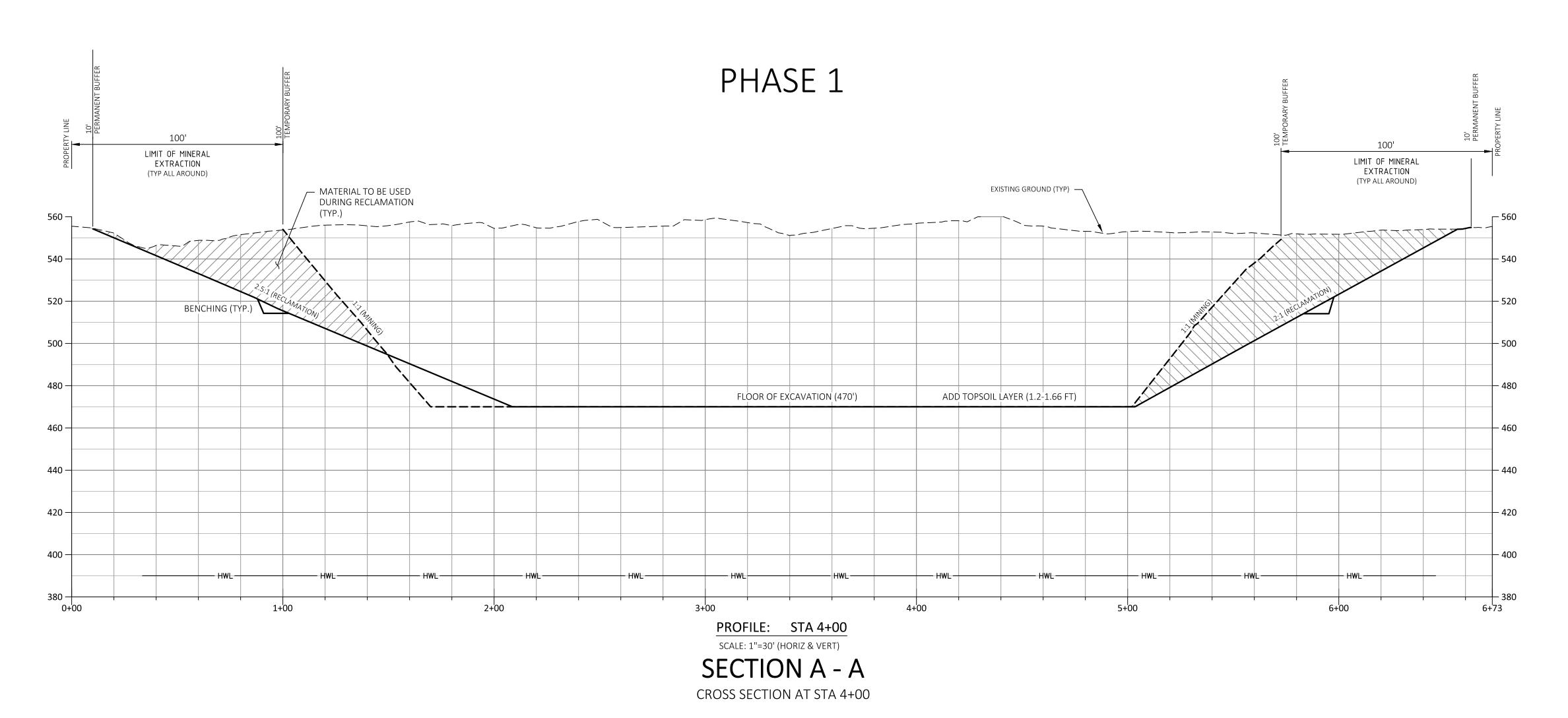
7 of 16

\PROJECTS\JEPSON PROJECTS\2019\19030 - SKAGIT AGGREGATES - (ROCKPORT, 50796 SR20) - [PS]\03-SURV\C-DRAWINGS\1-CADD\EXISTING - 19030-ROCKPORT - RCROTEAU - 4/19/2024 3:20:55 PM


STA 0+00.00 TO STA 6+00.00



SECTION B - B







PREPARED FOR: SKAGIT AGGREGATES, L.L.C.

PHASE 1 CROSS SECTIONS

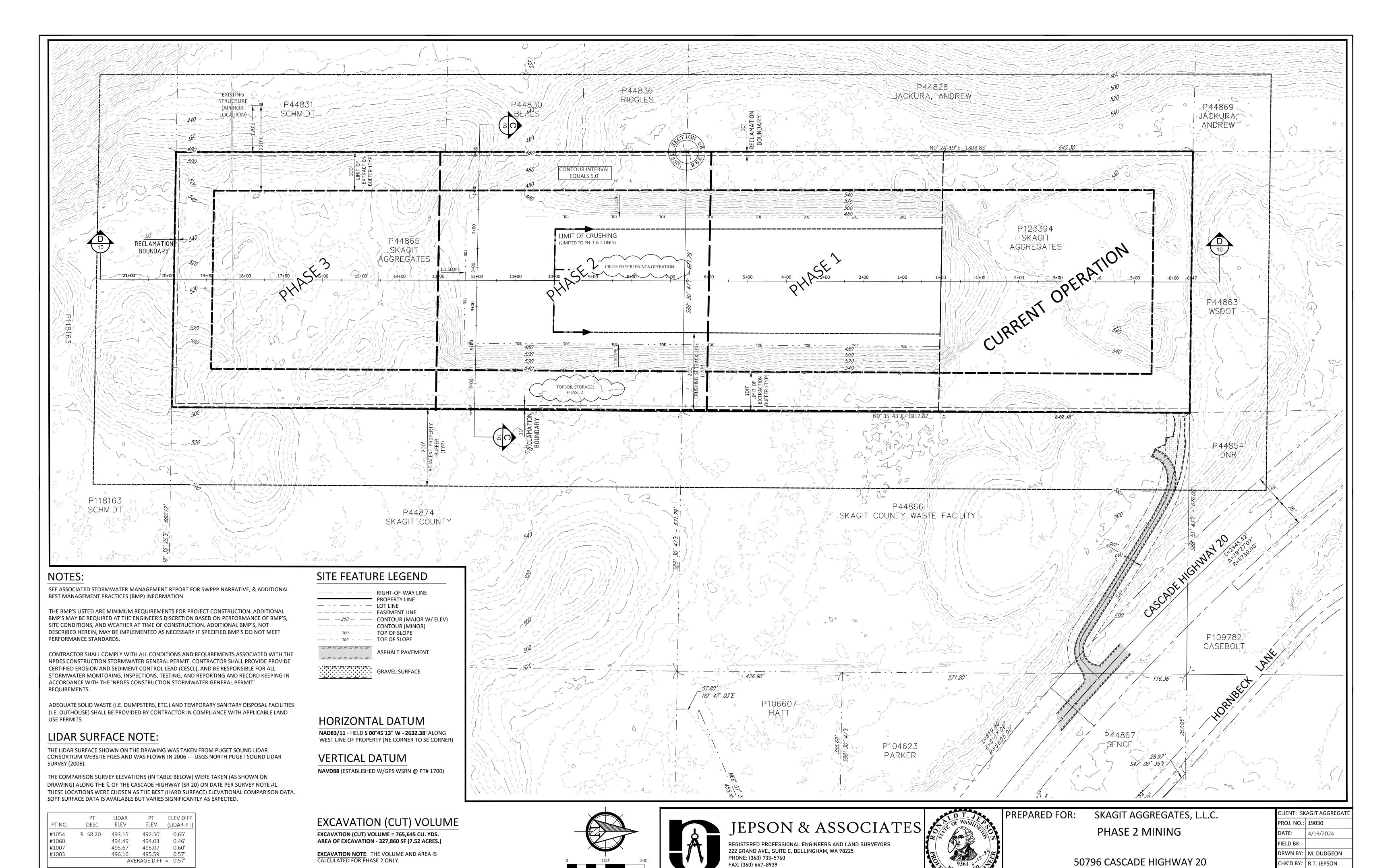
MINING

50796 CASCADE HIGHWAY 20

SKAGIT COUNTY, WASHINGTON

CLIENT: SK	AGIT AGGREGATE
PROJ. NO.:	19030
DATE:	4/19/2024
FIELD BK:	
DRWN BY:	M. DUDGEON
CHK'D BY:	R.T. JEPSON
SHEET:	8 of 16

:\PROJECTS\JEPSON PROJECTS\2019\19030 - SKAGIT AGGREGATES - (ROCKPORT, 50796 SR20) - [PS]\03-SURV\C-DRAWINGS\1-CADD\EXISTING - 19030-ROCKPORT - RCROTEAU - 4/19/2024 3:20:57 PM

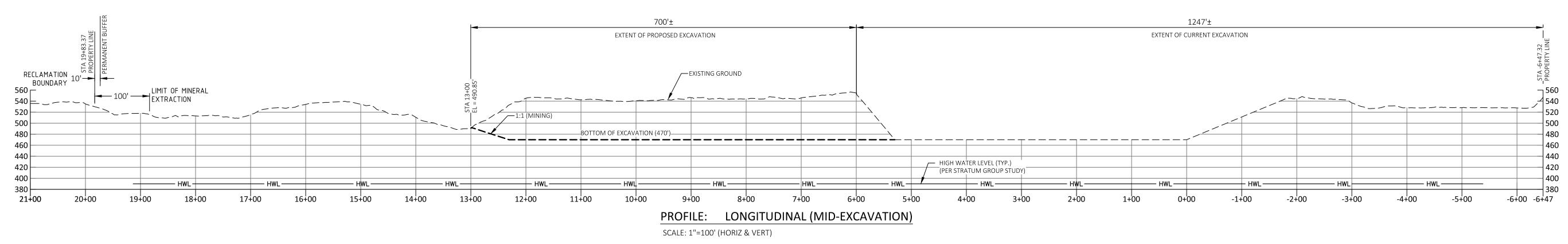


EMAIL: cmjepson@jepsonengineering.com

SKAGIT COUNTY, WASHINGTON

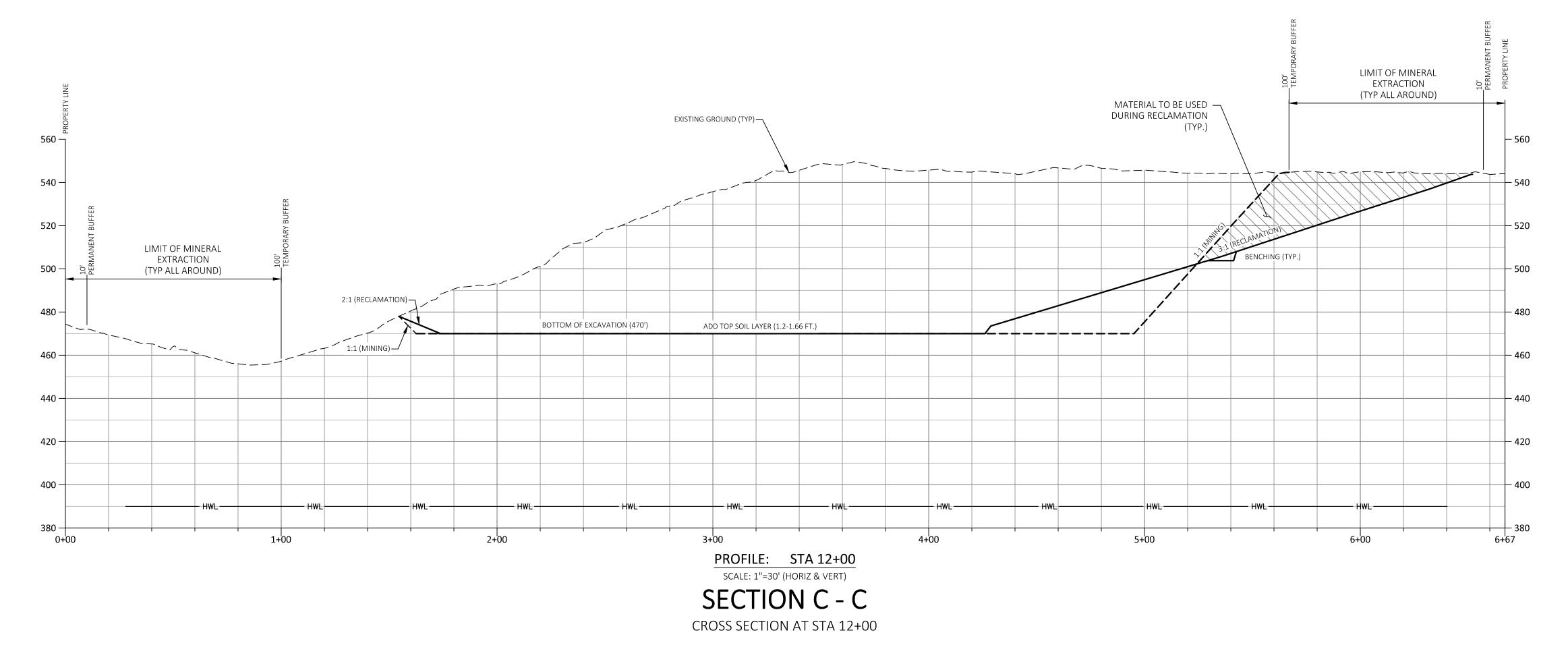
:\PROJECTS\JEPSON PROJECTS\2019\19030 - SKAGIT AGGREGATES - (ROCKPORT, 50796 SR20) - [PS]\03-SURV\C-DRAWINGS\1-CADD\EXISTING - 19030-ROCKPORT - RCROTEAU - 4/19/2024 3:20:59 PM

## PHASE 2




SECTION D - D

## PHASE 2







PREPARED FOR: SKAGIT AGGREGATES, L.L.C.

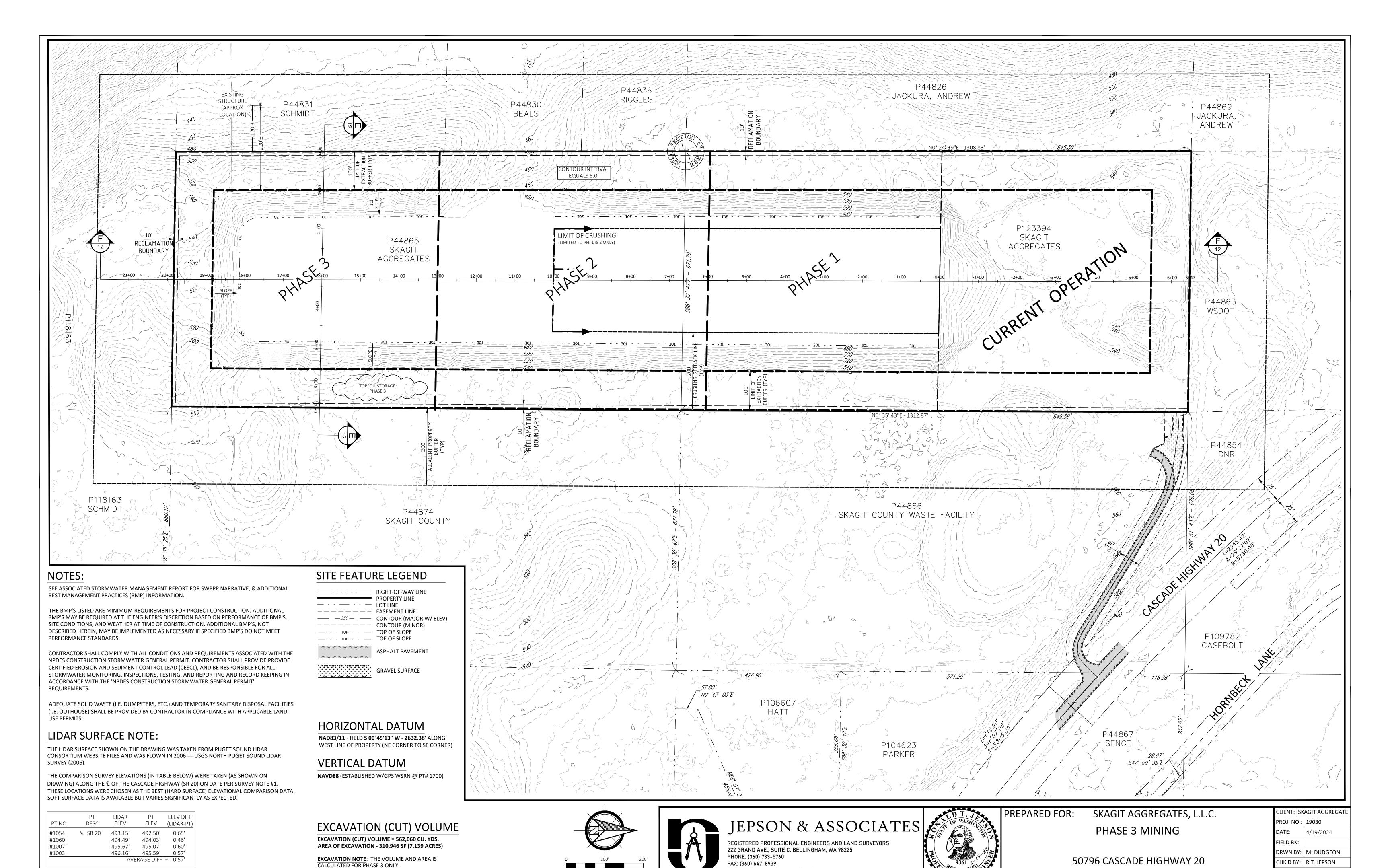
PHASE 2 CROSS SECTIONS

MINING

50796 CASCADE HIGHWAY 20

SKAGIT COUNTY, WASHINGTON

CLIENT: S	KAGIT AGGREGATE
PROJ. NO.:	19030
DATE:	4/19/2024
FIELD BK:	
DRWN BY:	M. DUDGEON
CHK'D BY:	R.T. JEPSON
SHEET:	LO of 16



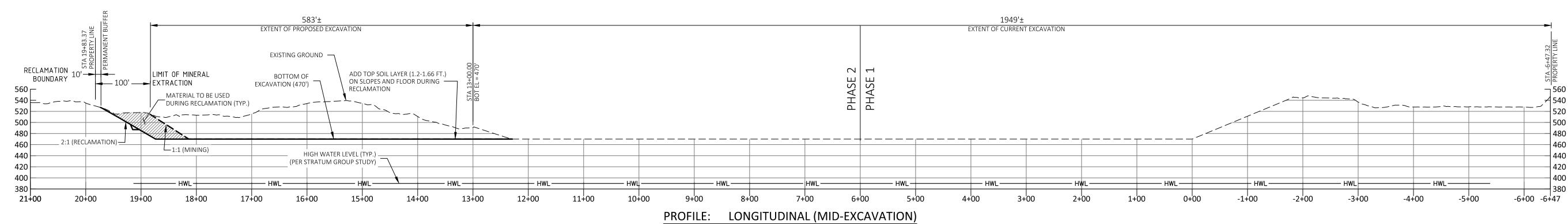
EMAIL: cmjepson@jepsonengineering.com

SKAGIT COUNTY, WASHINGTON

SHEET: 11 of 16

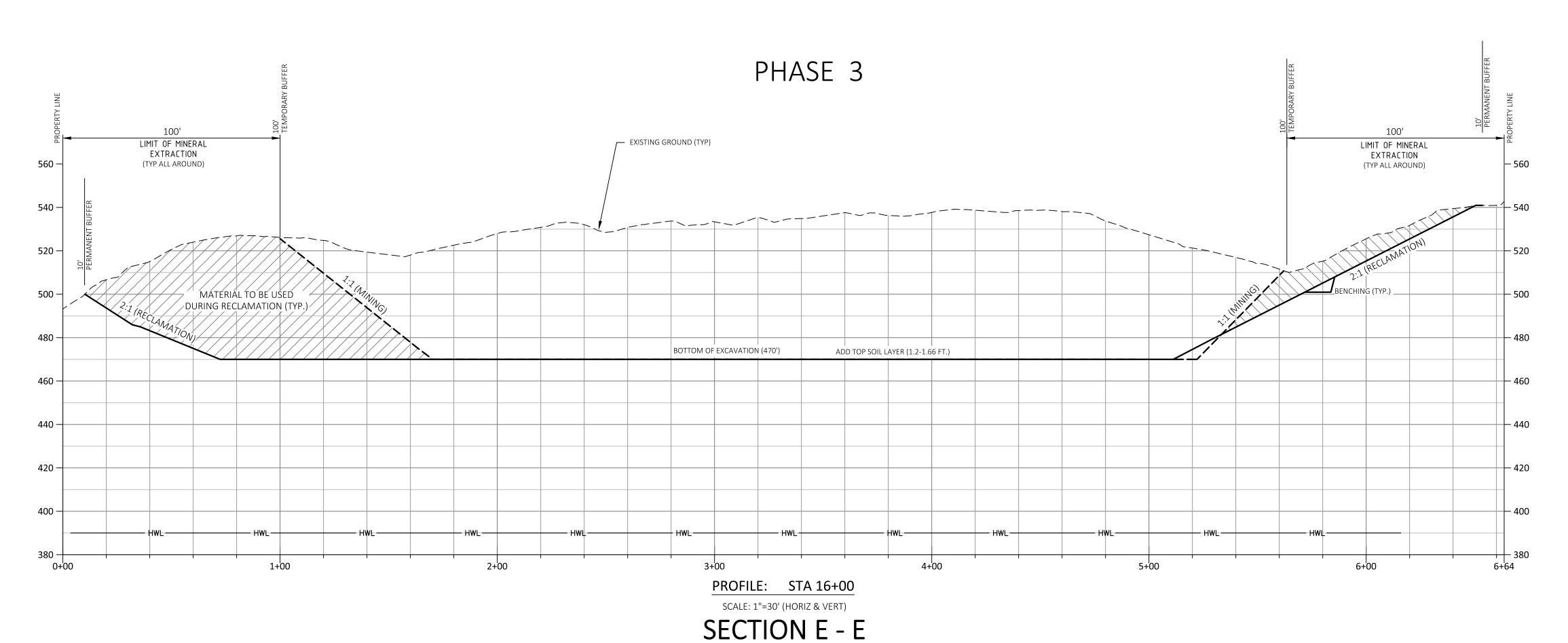
\PROJECTS\JEPSON PROJECTS\2019\19030 - SKAGIT AGGREGATES - (ROCKPORT, 50796 SR20) - [PS]\03-SURV\C-DRAWINGS\1-CADD\EXISTING - 19030-ROCKPORT - RCROTEAU - 4/19/2024 3:21:03 PM

## PHASE 3




SECTION F - F

SCALE: 1"=100' (HORIZ & VERT)



CROSS SECTION AT STA 16+00



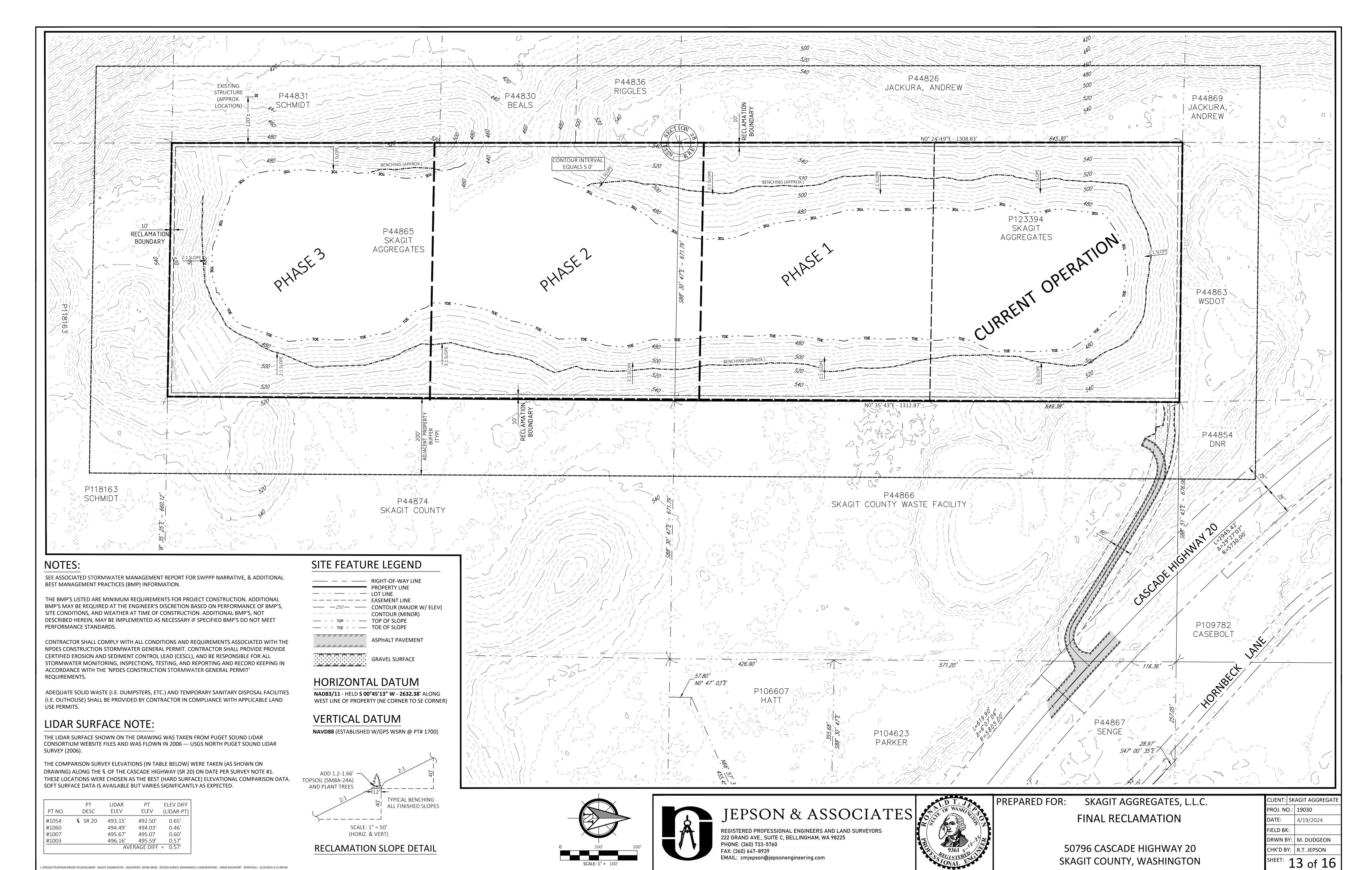


PREPARED FOR: SKAGIT AGGREGATES, L.L.C. PHASE 3 CROSS SECTIONS MINING 50796 CASCADE HIGHWAY 20

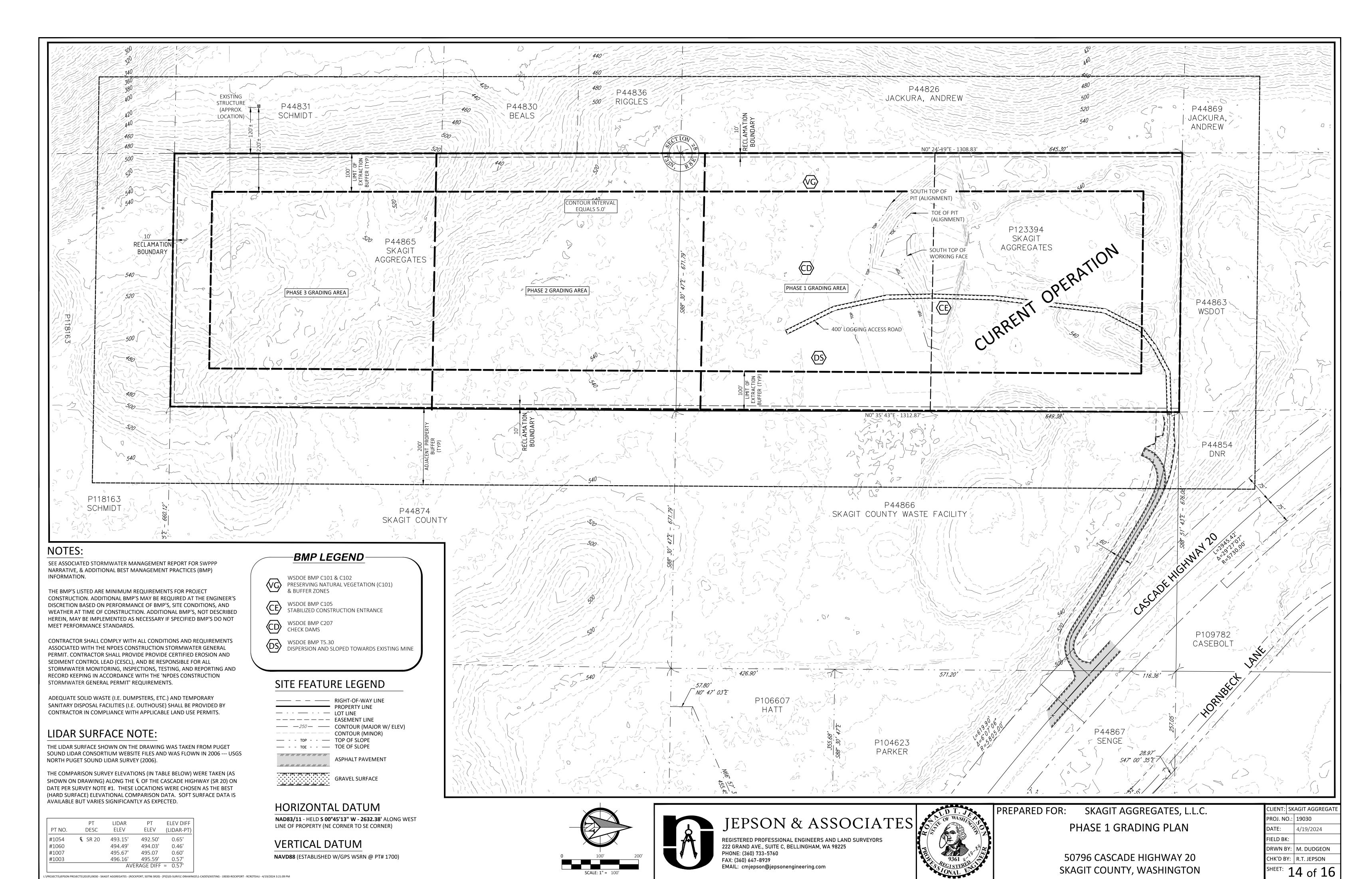
SKAGIT COUNTY, WASHINGTON

CLIENT: S	KAGIT AGGREGATE
PROJ. NO	.: 19030
DATE:	4/19/2024
FIELD BK:	
DRWN BY	: M. DUDGEON
CHK'D BY	: R.T. JEPSON
SHEET:	12 of 16

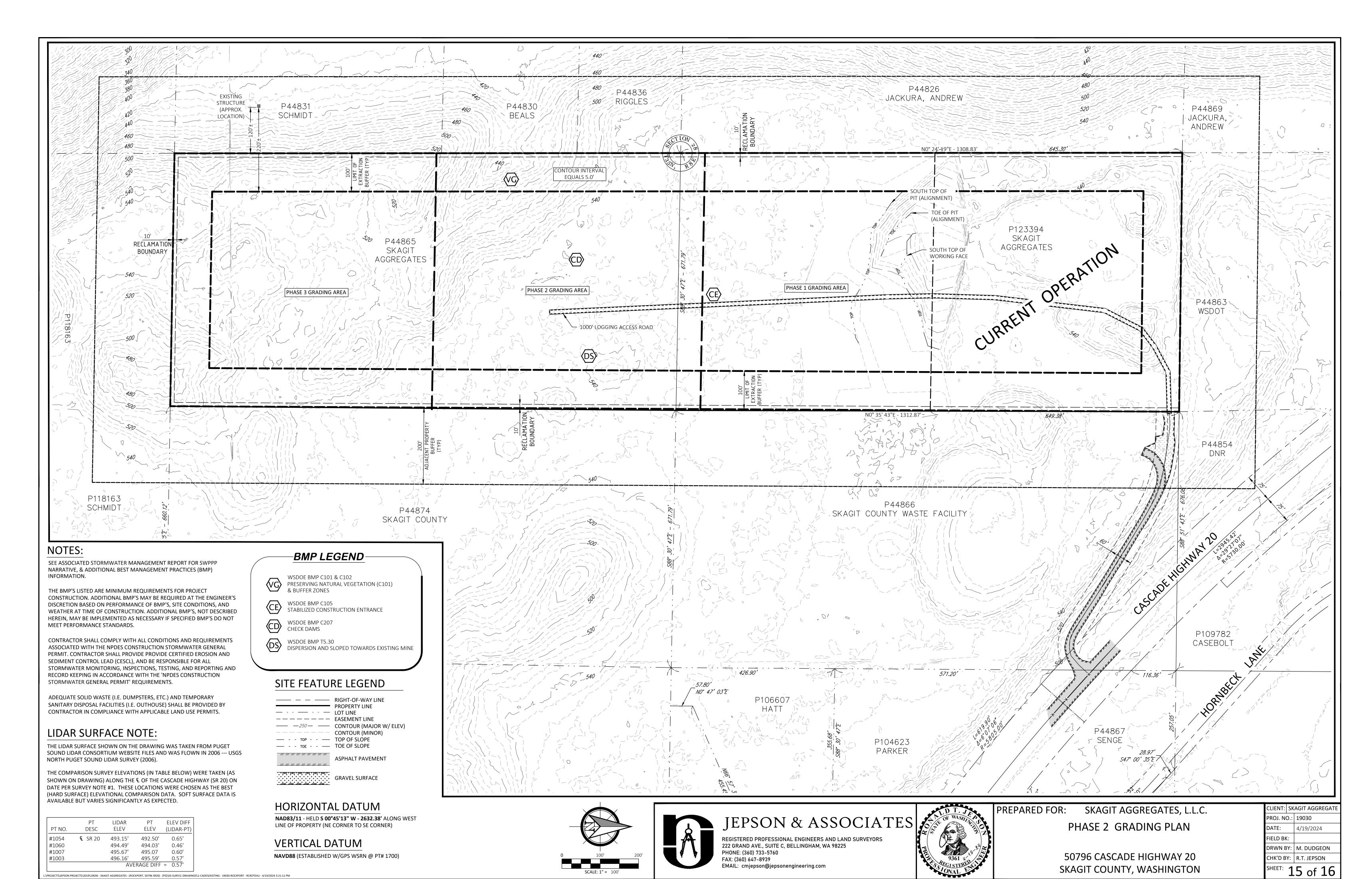
:\PROJECTS\JEPSON PROJECTS\2019\19030 - SKAGIT AGGREGATES - (ROCKPORT, 50796 SR20) - [PS]\03-SURV\C-DRAWINGS\1-CADD\EXISTING - 19030-ROCKPORT - RCROTEAU - 4/19/2024 3:21:05 PM



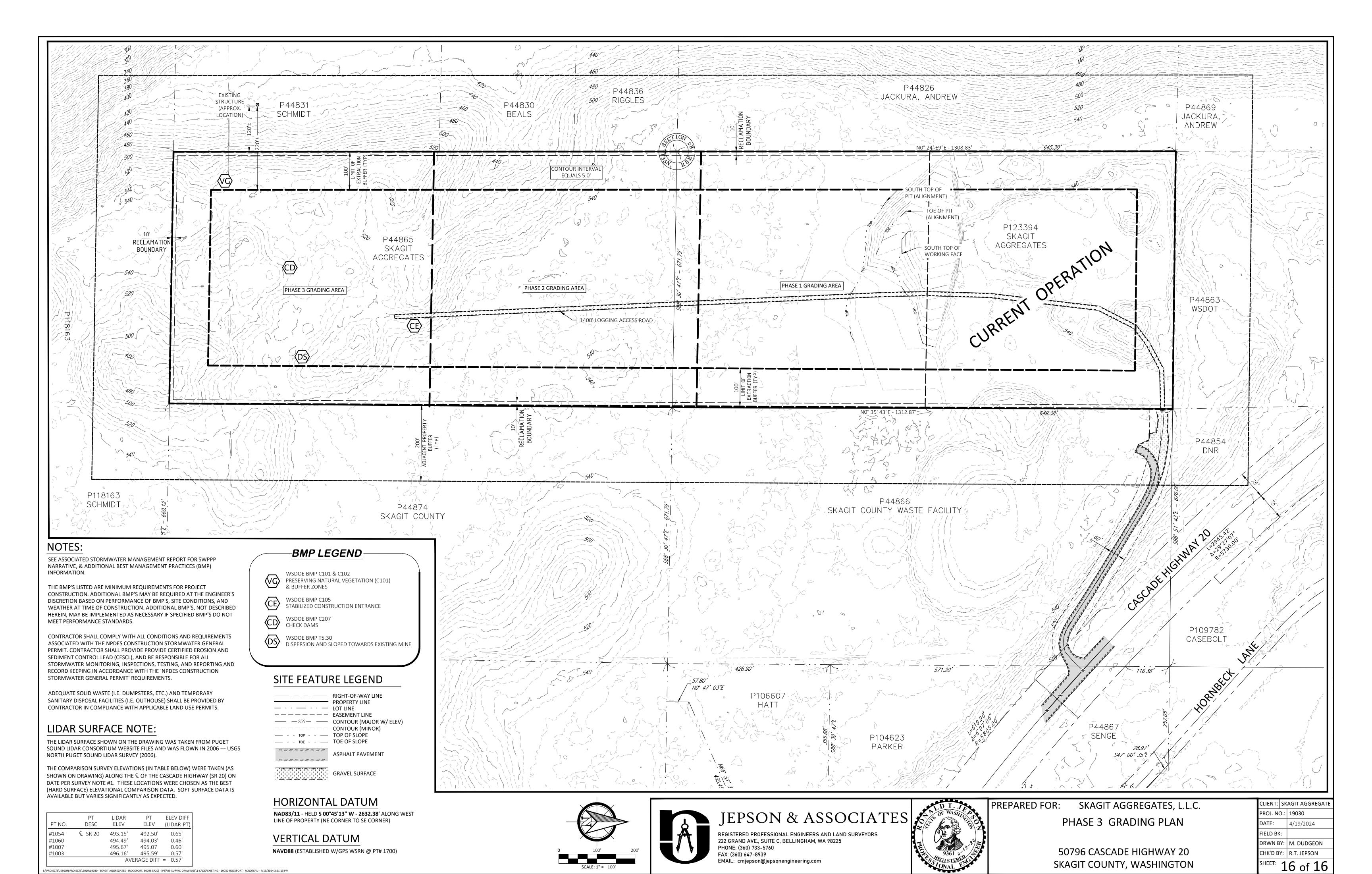
PROJECTS\JEPSON PROJECTS\2019\19030 - SKAGIT AGGREGATES - (ROCKPORT, 50796 SR20) - [PS]\03-SURV\C-DRAWINGS\1-CADD\EXISTING - 19030-ROCKPORT - RCROTEAU - 4/19/2024 3:21:08 PM



\PROJECTS\JEPSON PROJECTS\2019\19030 - SKAGIT AGGREGATES - (ROCKPORT, 50796 SR20) - [PS]\03-SURV\C-DRAWINGS\1-CADD\EXISTING - 19030-ROCKPORT - RCROTEAU - 4/19/2024 3:21:09 PM



\PROJECTS\JEPSON PROJECTS\2019\19030 - SKAGIT AGGREGATES - (ROCKPORT, 50796 SR20) - [PS]\03-SURV\C-DRAWINGS\1-CADD\EXISTING - 19030-ROCKPORT - RCROTEAU - 4/19/2024 3:21:11 PM



APROJECTS\JEPSON PROJECTS\2019\19030 - SKAGIT AGGREGATES - (ROCKPORT. 50796 SR20) - [PS]\03-SURV\C-DRAWINGS\1-CADD\EXISTING - 19030-ROCKPORT - RCROTEAU - 4/19/2024 3;21:13 PM